TRANSBAY TOWER

101 1st Street, San Francisco

TJPA Board Presentation November 19, 2012


HINES I Pelli Clarke Pelli Architects

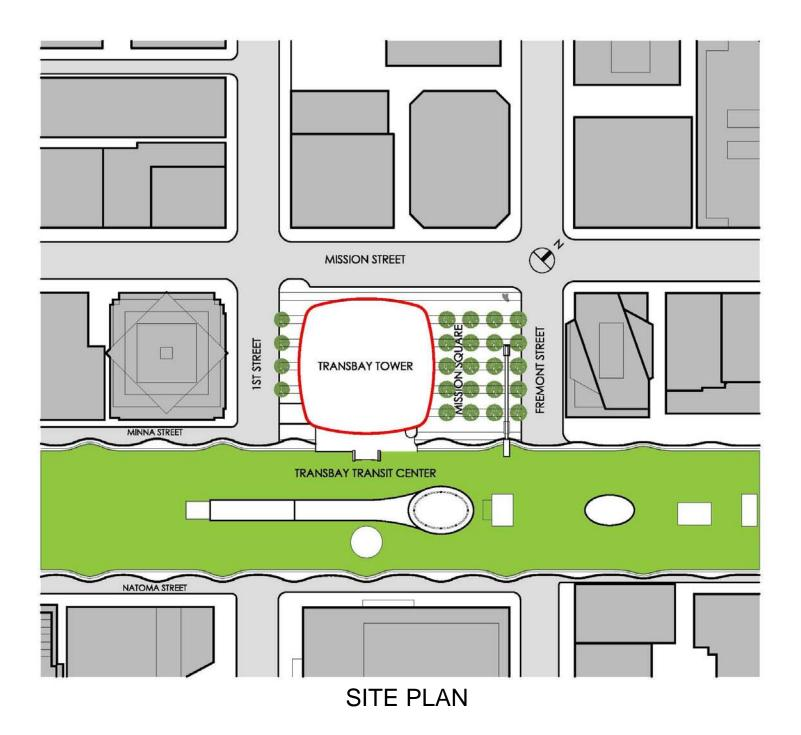


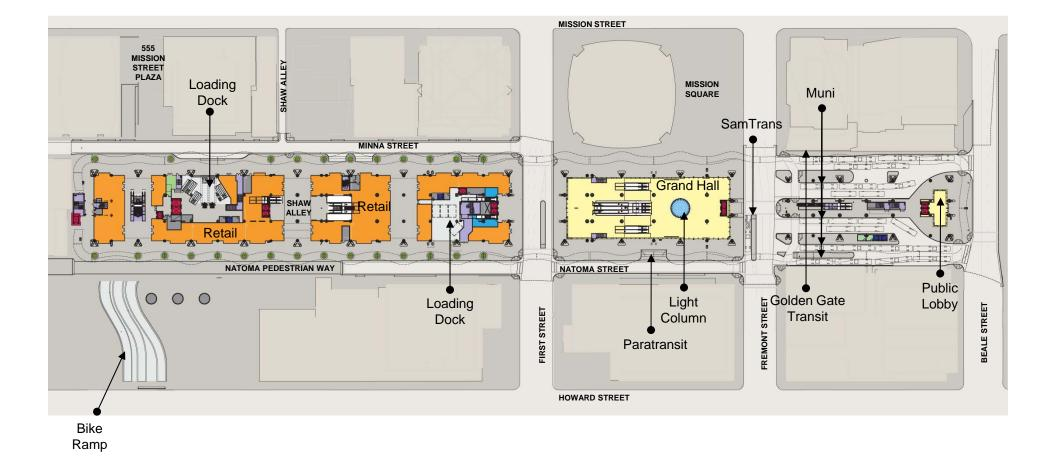




AERIAL PHOTOS OF SITE



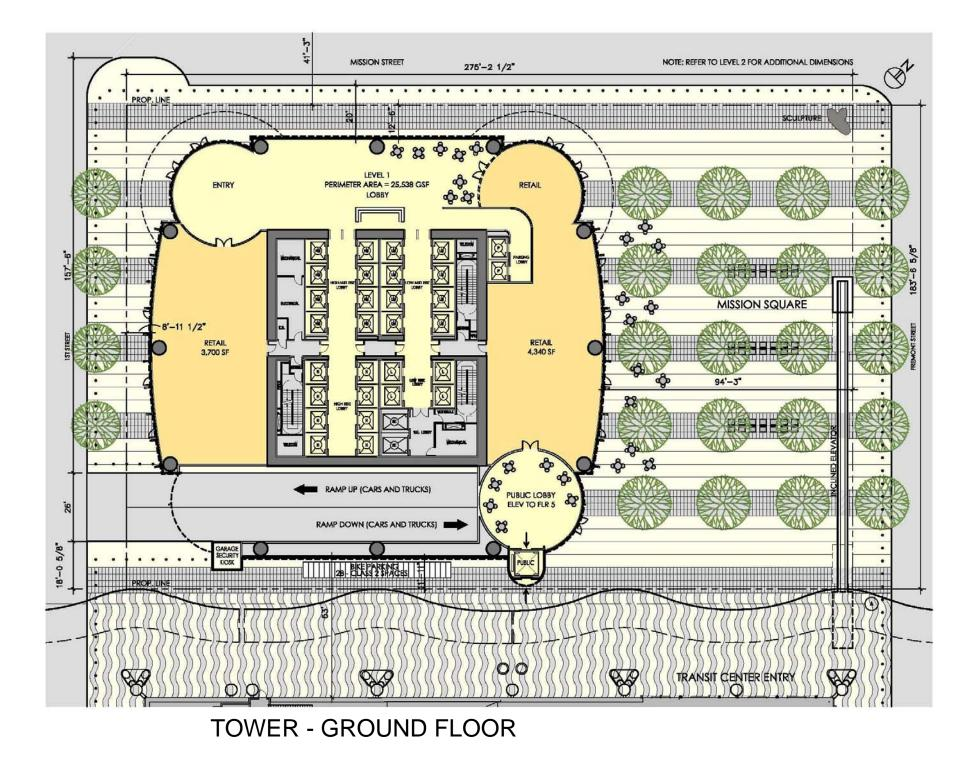




SITE PLAN: TRANSIT CENTER & TOWER




TRANSIT CENTER SECTION



VIEW FROM 1ST & MISSION STREETS



VIEW FROM 1ST & MINNA STREETS





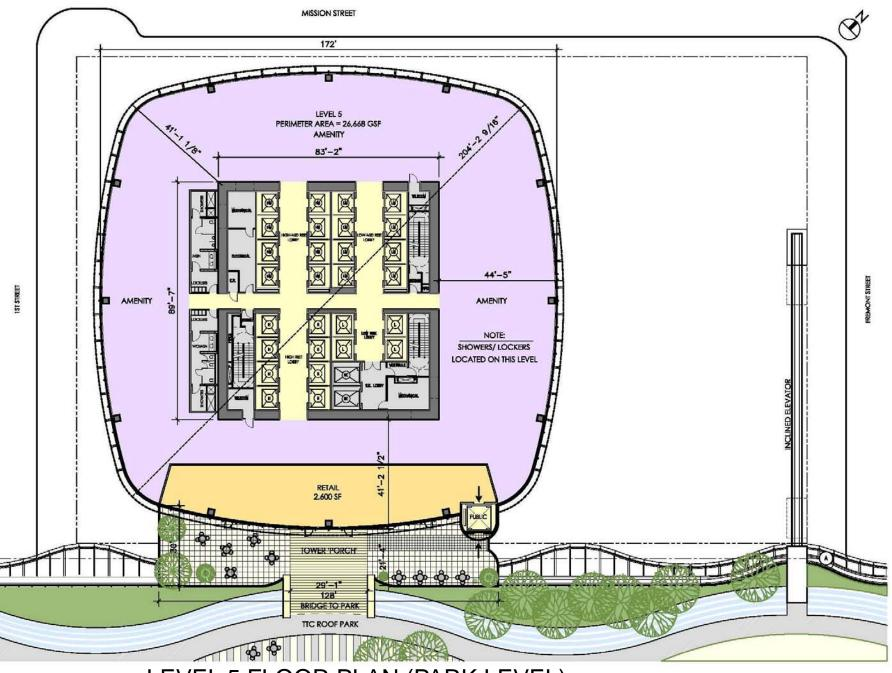
VIEW FROM MISSION AND FREMONT STREETS

VIEW FROM MISSION STREET





VIEW FROM TRANSIT CENTER ENTRY



LEVEL 5 FLOOR PLAN (PARK LEVEL)






VIEW OF TOWER RETAIL PORCH



VIEW OF PORCH FROM TRANSIT CENTER PARK

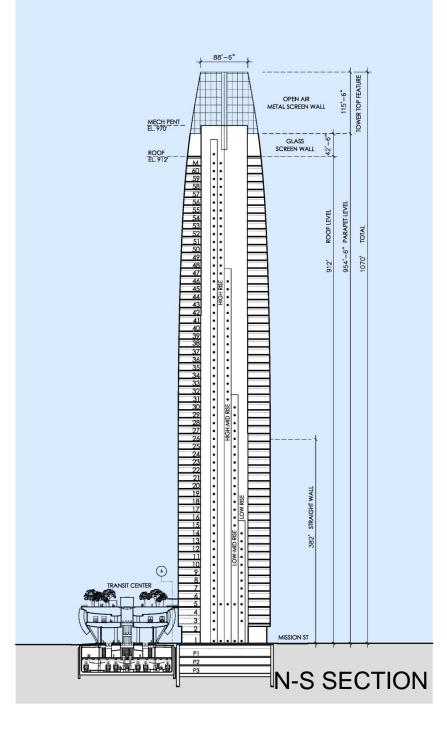


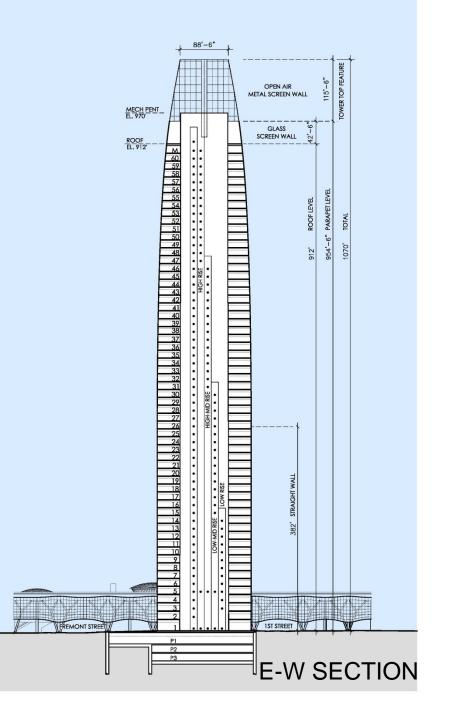
VIEW OF TRANSIT CENTER PARK NEAR TOWER BRIDGE

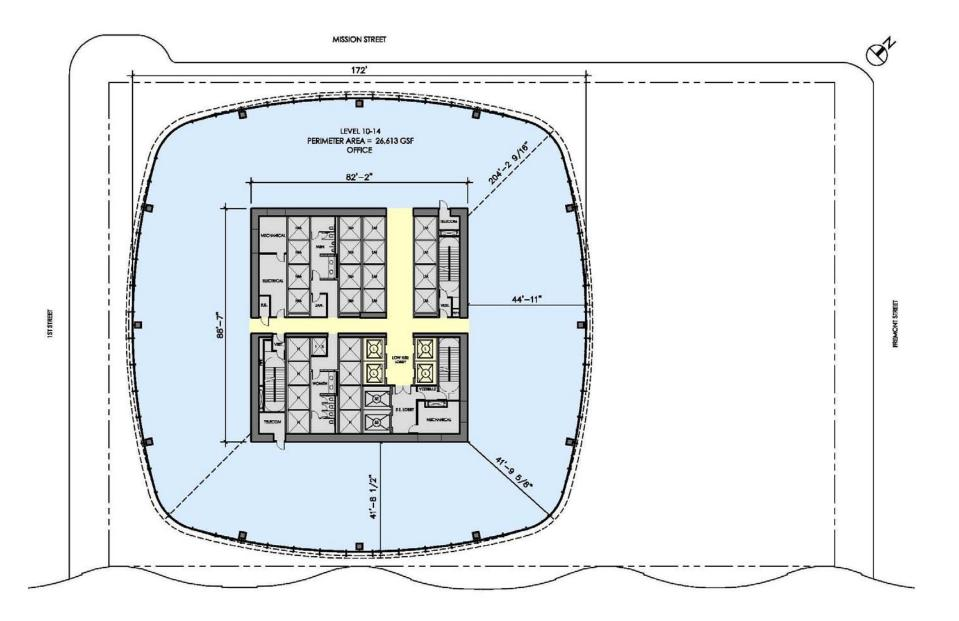




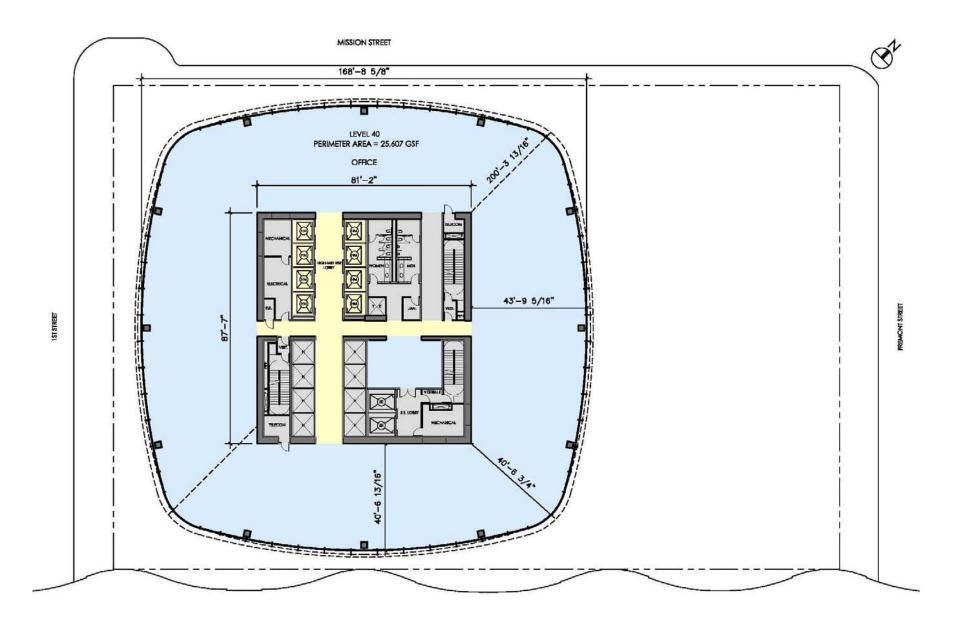
TOWER DESIGN



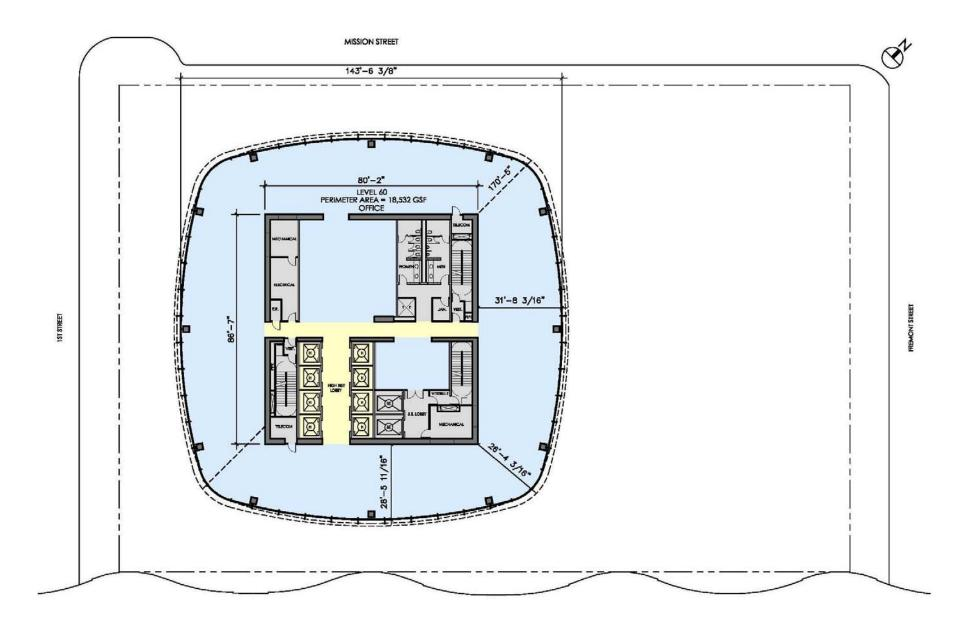




TOWER FLOOR PLAN – LOWER TOWER




TOWER FLOOR PLAN – MID TOWER




TOWER FLOOR PLAN – HIGHEST FLOOR





VIEW FROM OFFICE FLOOR INTERIOR



VIEW FROM BAY BRIDGE







VIEW FROM END OF PIER 7



VIEW FROM RAMP NEAR HARRISON



VIEW FROM POTRERO HILL – MISSOURI AND MARIPOSA



VIEW FROM DOLORES PARK – 20TH AND CHURCH

